Day in the Life of the Hudson River Estuary October 4, 2012





3500 students and educators
70 sites on the Hudson River and NYC waterways
1600 fish caught and released



Schuylerville, Upper Hudson



Peebles Island, where the Mohawk meets the Hudson



Green Island



Ulster Landing





Croton Point



Ossining



Nyack



Piermont Pier



Hastings-on-Hudson



Sherman Creek, NYC



Brooklyn Bridge, NYC



Schooner Pioneer, NYC



Gerritsen Creek, NYC





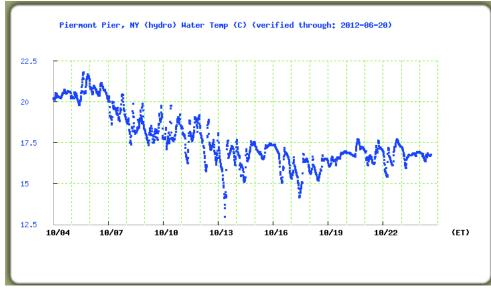
One day, many species





Water Temperature?

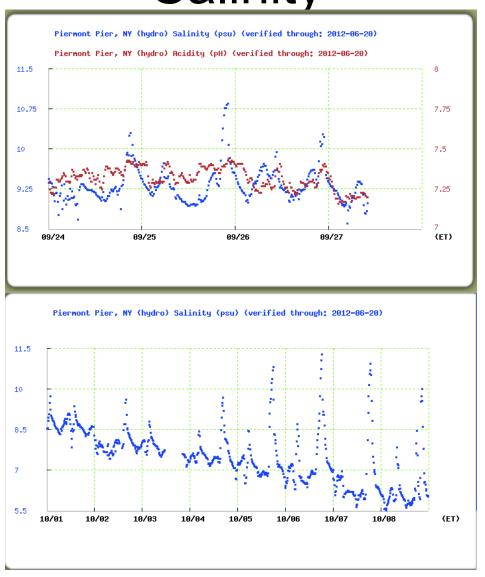




Cooling trend after 10/4/12



Salinity

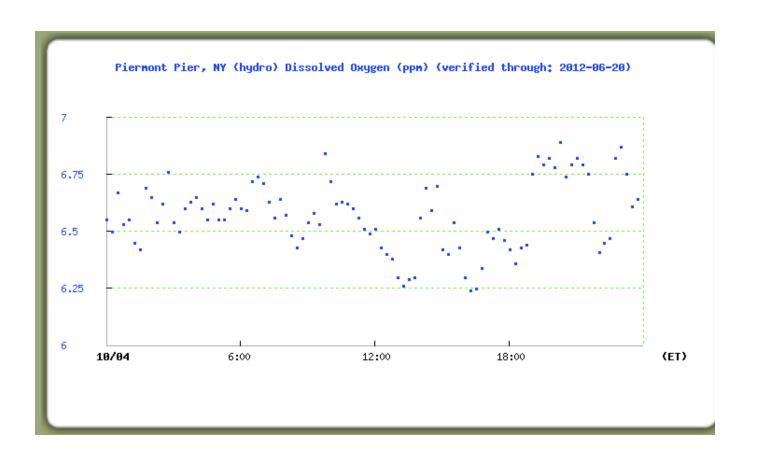


Dropping going into Day in the Life and continues to fall after.



Predictions

Dissolved Oxygen





Vallisneria (Water Celery)

 Throughout the river Vallisneria amounts were low after Hurricane Irene tore through the system in August 2011.





Catch data for some of the sites on Oct 4th, 2012 Albany River Mile Site Atlantic Silverside (or related Herring Killifish Spottail Shiner Bluefish Striped Bass Banded waterway) 153 Green Is./Troy 254 115 Cohotate 52 19 12 28 92 Kingston 76 Poughkeepsie 18 47 Kowawese 1 10 58 31 Nyack 60 25 3 179 16 Piermont East River Brooklyn Bridge NY Harbor Staten Island 112 Fill in the totals:

For the sites listed, which fish was caught in the greatest numbers on October 4th?

Catch data for some of the sites on Oct 4th, 2012 Albany River Mile Site Atlantic Silverside (or related Herring Killifish Spottail Shiner Striped Banded waterway) 153 Green Is./Trov 254 115 52 19 Cohotate 12 92 28 Kingston 76 Poughkeepsie 47 18 Kowawese 10 58 31 Nyack 60 25 3 179 16 Piermont East River Brooklyn Bridge NY Harbor Staten Island 112 Fill in the totals: 316 355

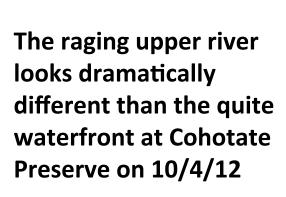
For the sites listed, which fish was caught in the greatest numbers on October 4th?

Atlantic silversides, with spottail shiners as a close second

Hudson origin & down












Black bears in the Upper Hudson/Adirondacks





Blue Crab newly molted on the top with discarded shell below







Spatial Data

(salinity and fish on October 4, 2012)

·Hudson NY RM 118: 0.087 ppt; banded killifish & sunfish





Verplanck RM 41: 2.4 ppt; Atlantic silversides & striped bass





Bay Ridge Flats RM -1: 23 ppt; seahorse & windowpane flounder



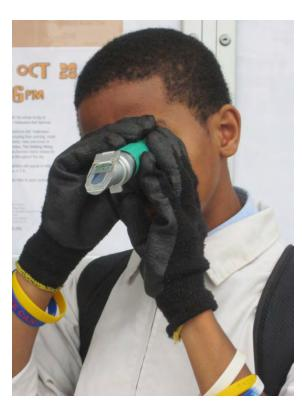


Day in the Life of the Hudson River Estuary October 4, 2012









Explore more at:

http://www.ldeo.columbia.edu/edu/k12/snapshotday/